## Notice of a Meeting **Dalworthington Gardens Planning and Zoning Commission**

March 28, 2022 at 6:00 P.M.

#### City Hall Council Chambers, 2600 Roosevelt Drive, Dalworthington Gardens, Texas

- 1. Call to Order
- 2. Approval of November 15, 2021 minutes.
- 3. Consider approval of an application from Eric Strickland for a replat of Lot 1-R-1, Block 1, Strickland Addition, being a replat of a portion of Lot 1, Block 1, Strickland Addition, an addition to the City of Dalworthington Gardens, Tarrant County, Texas, according to the plat recorded in Instrument No. D217254340, plat records, Tarrant County, Texas and Lot 1-R-2, Gargano Estates, being a replat of a portion of Lot 1, Block 1, of said Strickland Addition, and all of Lot 2, Gargano Estates, an addition to the City of Dalworthington Gardens, Tarrant County, Texas as recorded in Volume 388-215, Page 70, P.R.T.C.T., and being adjacent to location commonly known as 3201 Sieber Drive.
  - i. Public hearing
  - ii. Discussion and possible action
- 4. Adjourn

#### CERTIFICATION

This is to certify that a copy of the **March 28, 2022** Planning and Zoning Commission Agenda was posted on the City Hall bulletin board, a place convenient and readily accessible to the general public at all times, and to the City's website, <a href="www.cityofdwg.net">www.cityofdwg.net</a>, in compliance with Chapter 551, Texas Government Code.

DATE OF POSTING:	TIME OF POSTING:	TAKEN DOWN:
Lola Hazel, City Administrator		

#### Dalworthington Gardens Planning and Zoning Commission Meeting Minutes November 15, 2021

#### 1. Call to Order

Chairperson Todd Batiste called the meeting to order at 6:02 p.m. with the following present:

#### **Members Present:**

Todd Batiste, Chairperson Maurice Clark, Vice Chairperson Johanna Storm Brian Colin, Alternate (arrived at 6:04 p.m.)

#### **Members Absent:**

Paul Sweitzer Brad Catlett, Alternate

#### **Staff and Council Present:**

Laurie Bianco, Mayor Lola Hazel, City Administrator

#### 2. Minutes

- i. April 26, 2021 meeting minutes
- ii. October 19, 2021 meeting minutes

A motion was made by Commissioner Johanna Storm and seconded by Commissioner Maurice Clark to approve the meeting minutes for April 26, 2021 and October 19, 2021.

Motion carried by the following vote:

Ayes: Members Clark and Storm

Nays: Nays

- 3. Consider approval of an application from Laurie Bianco for a final plat of Lot 1, Block 1, Bianco Estate, an addition to the City of Dalworthington Gardens, Tarrant County, Texas, being 12.060 acres of land located in the J.W. Hale Survey, Abstract No. 802, Dalworthington Gardens, Tarrant County, Texas, and commonly known as 2801 Pleasant Ridge.
  - i. Public hearing
  - ii. Discussion and possible action

Background information on this item: Section 10.02.004 of the City's Code of Ordinance states, "No building permit shall be issued for the construction of improvements on any property not platted..." Mrs. Bianco has submitted a plat application to combine properties located at 2701 and 2801 Pleasant Ridge Road.

In accordance with Section 10.02.031, the city determined the plat application to be complete on July 20, 2021. In accordance with Section 10.02.094, the plat application was then forwarded to the city engineer for review. On October 5, 2021, the city engineer conducted his third and final review of the plat, determined the plat conforms with the City's subdivision ordinance, and recommends approval of the plat.

The city has notified all property owners within 200' and included information on how to provide public comments at both the planning and zoning meeting and city council meeting.

Local Government Code, Chapter 212, states plats that satisfy all applicable regulations must be approved. The proposed plat satisfies all requirements of city ordinances. As such, staff recommends approval of this plat. Chairperson Todd Batiste opened the public hearing at 6:04 p.m.

With no one desiring to speak, Chairperson Todd Batiste closed the public hearing at 6:04 p.m.

A motion was made by Commissioner Maurice Clark and seconded by Commissioner Johanna Storm to approve an application from Laurie Bianco for a final plat of Lot 1, Block 1, Bianco Estate, an addition to the City of Dalworthington Gardens, Tarrant County, Texas, being 12.060 acres of land located in the J.W. Hale Survey, Abstract No. 802, Dalworthington Gardens, Tarrant County, Texas, and commonly known as 2801 Pleasant Ridge.

Motion carried by the following vote: Ayes: Members Clark, Storm, and Colin

Nays: Nays

#### 4. Adjourn

The meeting was adjourned at 6:07 p.m.

#### **Staff Agenda Report**

**Agenda Subject**: Consider approval of an application from Eric Strickland for a replat of Lot 1-R-1, Block 1, Strickland Addition, being a replat of a portion of Lot 1, Block 1, Strickland Addition, an addition to the City of Dalworthington Gardens, Tarrant County, Texas, according to the plat recorded in Instrument No. D217254340, plat records, Tarrant County, Texas and Lot 1-R-2, Gargano Estates, being a replat of a portion of Lot 1, Block 1, of said Strickland Addition, and all of Lot 2, Gargano Estates, an addition to the City of Dalworthington Gardens, Tarrant County, Texas as recorded in Volume 388-215, Page 70, P.R.T.C.T., and being adjacent to location commonly known as 3201 Sieber Drive.

**Background Information:** Section 10.02.004 of the City's Code of Ordinance states, "No building permit shall be issued for the construction of improvements on any property not platted..."

3121 Sieber Drive which is owned by Ben Smith will be combined with the back half of the property at 3201 Sieber Drive (formerly owned by Eric Strickland and now owned by Bryson Swiggart).

In accordance with Section 10.02.031, the city determined the plat application to be complete on November 16, 2021 (initially received on June 17, 2021 but found to be incomplete). In accordance with Section 10.02.094, the plat application was then forwarded to the city engineer for review. On March 2, 2022, the city engineer conducted his final review of the plat, determined the plat conforms with the City's subdivision ordinance, and recommended approval of the plat.

The city has notified all property owners within 200' and included information on how to provide public comments at both the planning and zoning meeting and city council meeting.

Local Government Code, Chapter 212, states plats that satisfy all applicable regulations must be approved. The proposed plat satisfies all requirements of city ordinances. As such, staff recommends approval of this plat.

**Recommended Action/Motion**: Motion to approve an application from Eric Strickland for a replat of property adjacent to 3201 Sieber Drive.

**Attachments: Engineering Letter** 

Plat Application

Plat Site Plan Legal Notice

200' Notice Address List





Lola Hazel City Secretary, City of Dalworthington Gardens 2600 Roosevelt Drive, Dalworthington Gardens, Texas

RE: Strickland Addition/Gargano Addition Re-Plat and Site Plan Final Review

Lola,

We have reviewed the above referenced re-plat and have the following comments:

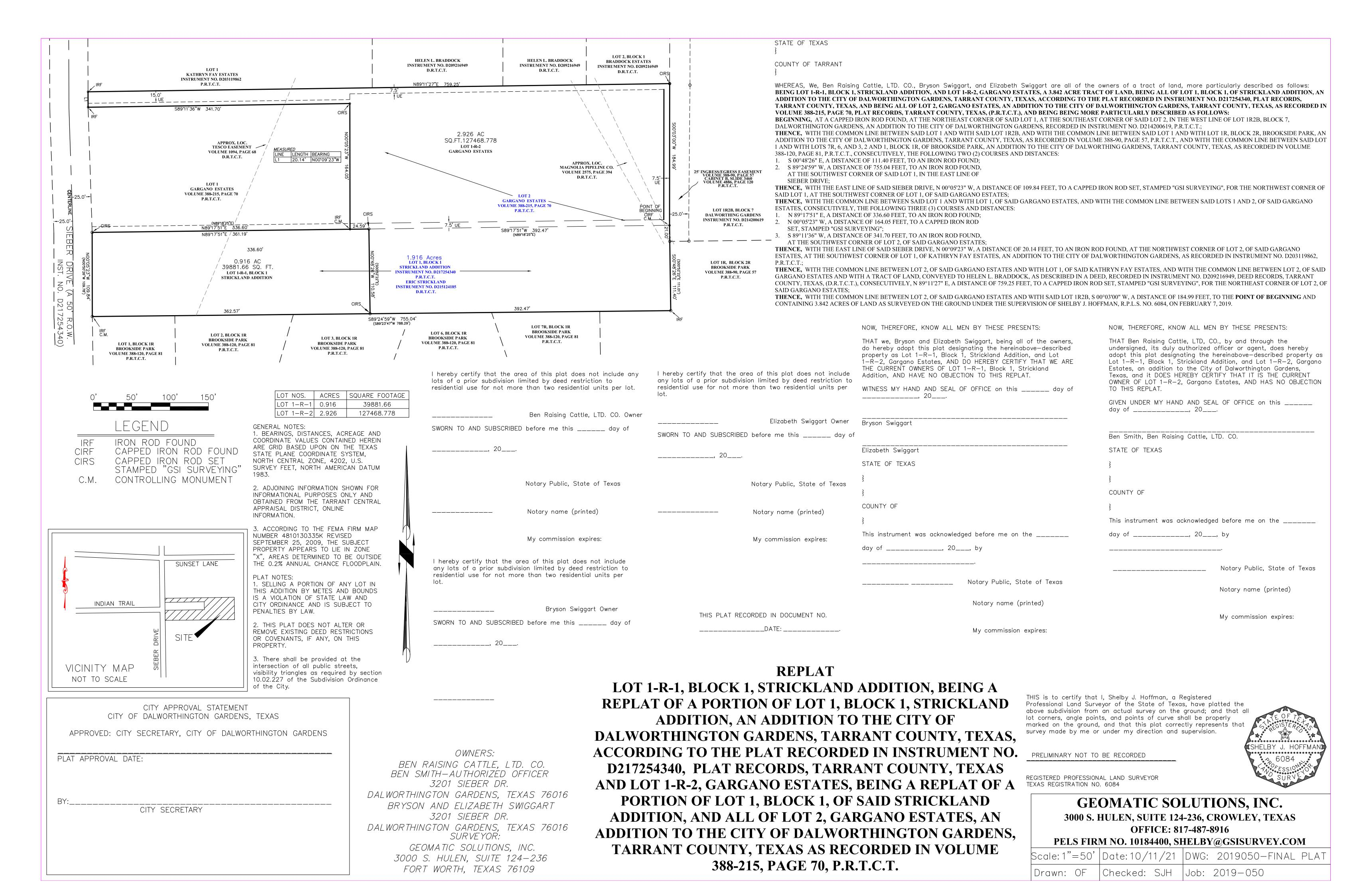
- 1. There are utility easements shown on the previous plat of Gargano Estates that are not reflected on this replat. See attached original copy that is more legible than the recorded version. **SATISFACTORILY COMPLETED.**
- 2. The owner's certificates need to be tailored to corporate and individual as appropriate for each entity, and need to match Appendix G and Appendix H of the Dalworthington Gardens Subdivision ordinance respectively. **SATISFACTORILY COMPLETED.**
- 3. City approval statement needs to be changed from Mayor to City Secretary on the signature line. **SATISFACTORILY COMPLETED.**
- 4. It is recommended that the preamble to the property description only include the current plat references for all of the property included in this replat as they exist today. **SATISFACTORILY COMPLETED.**
- 5. The dimension of 336.60' in the property description as shown on the previous markups has not been corrected. **SATISFACTORILY COMPLETED.**

We have reviewed the Site Plan for the above referenced re-plat and have the following comments:

- Key map needs to be updated to include all of the subject property that is included in the replat. SATISFACTORILY COMPLETED.
- 2. Show the approximate location of the existing water and sewer lines, as well as the approximate location and size of the proposed service line connections for both lots. If none are proposed, please note that on the Site Plan. **SATISFACTORILY COMPLETED.**
- 3. There are utility easements shown on the previous plat of Gargano Estates that are not reflected on this Site Plan. See attached original copy that is more legible than the recorded version. **SATISFACTORILY COMPLETED.**
- 4. Note the elevation datum of the contours depicted on the Site Plan. SATISFACTORILY COMPLETED.
- 5. Show existing and proposed zoning. SATISFACTORILY COMPLETED.
- 6. Show setback lines. SATISFACTORILY COMPLETED.
- 7. It is recommended that the preamble to the property description only include the current plat references for all of the property included in this replat as they exist today. **SATISFACTORILY COMPLETED.**
- 8. The dimension of 336.60' in the property description as shown on the previous markups has not been corrected. **SATISFACTORILY COMPLETED.**

I will note that the street frontage for Lot 1-R-2 Gargano Estates is only 20.14 feet. Sec. 10.02.183 (3)(C) states that the minimum width of a panhandle shall be 25 feet. However, this lot was approved by the city with this street frontage as it exists now on the original plat of Gargano Estates in 1988. We recommend this re-plat for approval. Thank You,

S. Erik Dumas, RPLS Director of Civil Surveying



GENERAL NOTES:

1. BEARINGS, DISTANCES, ACREAGE AND COORDINATE VALUES CONTAINED HEREIN ARE GRID BASED UPON ON THE TEXAS STATE PLANE COORDINATE SYSTEM, NORTH CENTRAL ZONE, 4202, U.S. SURVEY FEET, NORTH AMERICAN DATUM 1983. ALL ELEVATIONS ARE CORRELATED TO NAVD 88.

2. ADJOINING INFORMATION SHOWN FOR INFORMATIONAL PURPOSES ONLY AND OBTAINED FROM THE TARRANT CENTRAL APPRAISAL DISTRICT, ONLINE INFORMATION.

3. ACCORDING TO THE FEMA FIRM MAP NUMBER 4810130335K REVISED SEPTEMBER 25, 2009, THE SUBJECT PROPERTY APPEARS TO LIE IN ZONE "X", AREAS DETERMINED TO BE OUTSIDE THE 0.2% ANNUAL CHANCE FLOODPLAIN.
4. NO PROPOSED SERVICE LINE CONNECTIONS.

1. IVO I IVOI OBED BEIVIOE EII

PLAT NOTES:

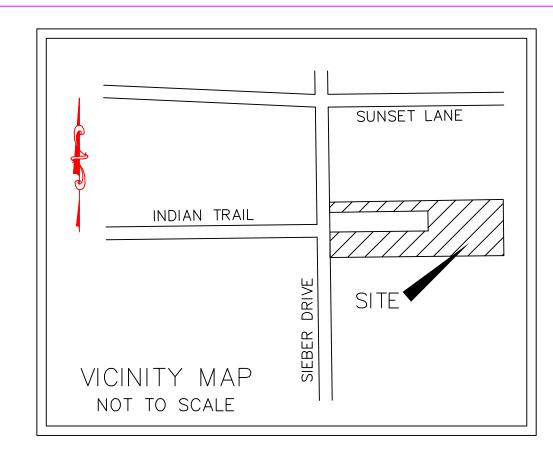
1. SELLING A PORTION OF ANY LOT IN THIS ADDITION BY METES AND BOUNDS IS A VIOLATION OF STATE LAW AND CITY ORDINANCE AND IS SUBJECT TO PENALTIES BY LAW.

2. THIS PLAT DOES NOT ALTER OR REMOVE EXISTING DEED RESTRICTIONS OR COVENANTS IF ANY ON THIS PROPERTY

RESTRICTIONS OR COVENANTS, IF ANY, ON THIS PROPERTY.

3. There shall be provided at the intersection of all public streets, visibility triangles as required by section 10.02.227 of the Subdivision Ordinance of the City.

4. CURRENT AND PROPOSED ZONING IS SF-1



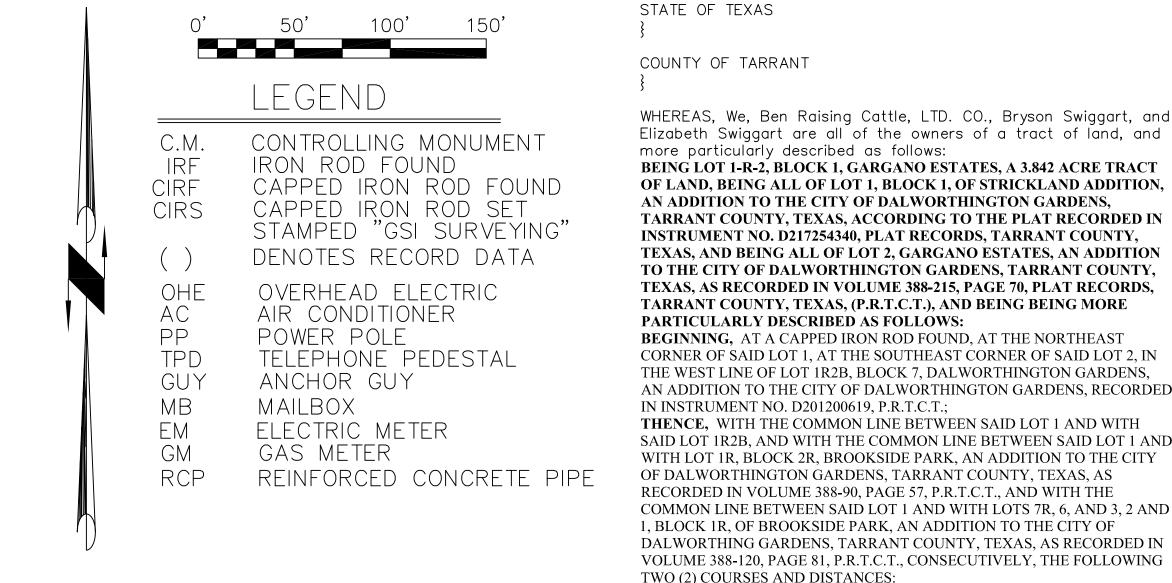
OWNERS:

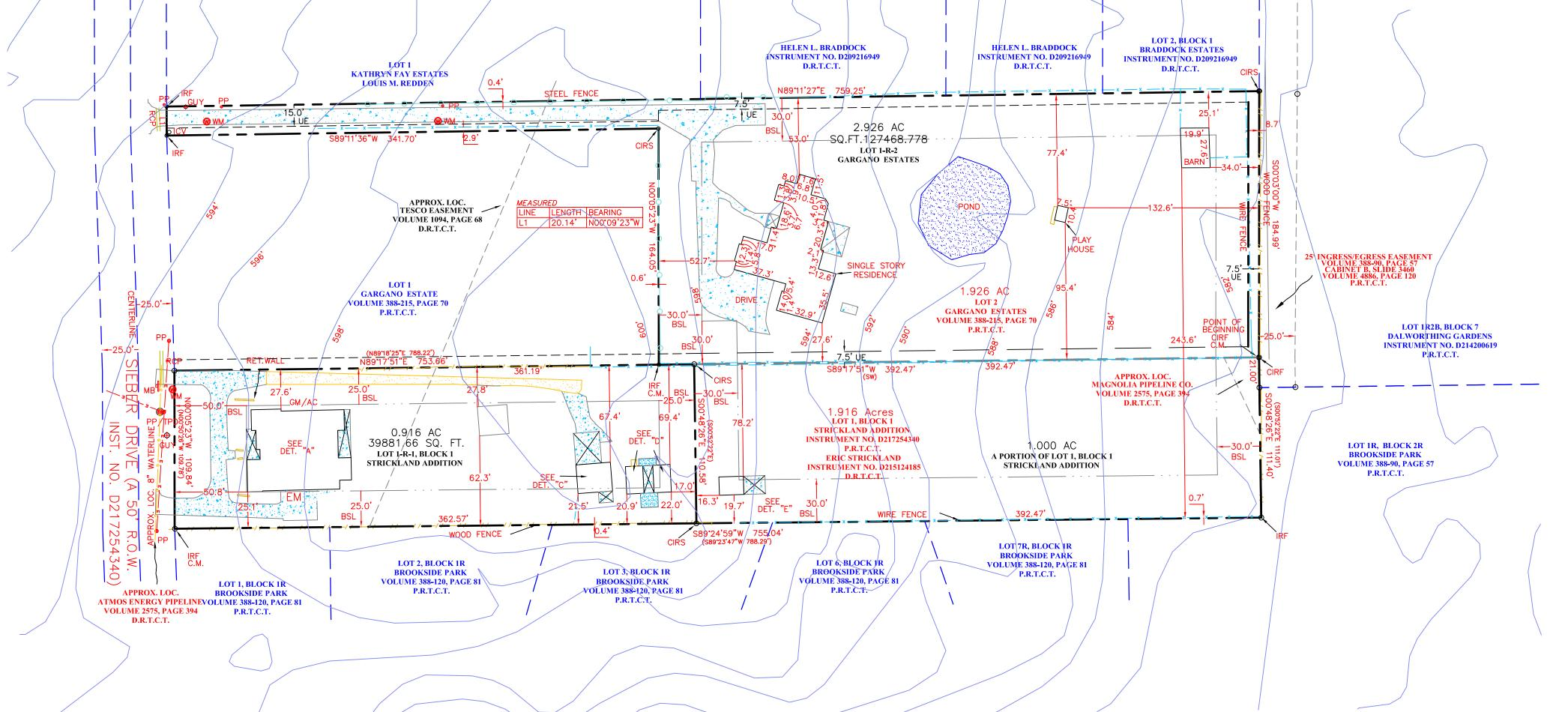
BEN RAISING CATTLE, LTD. CO.
BEN SMITH—AUTHORIZED OFFICER
3201 SIEBER DR.

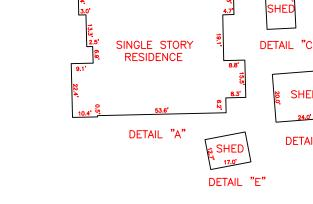
DALWORTHINGTON GARDENS, TEXAS 76016
BRYSON AND ELIZABETH SWIGGART
3201 SIEBER DR.

DALWORTHINGTON GARDENS, TEXAS 76016
SURVEYOR:
GEOMATIC SOLUTIONS, INC.
3000 S. HULEN, SUITE 124—236

FORT WORTH, TEXAS 76109







 LOT NOS.
 ACRES
 SQUARE FOOTAGE

 LOT 1-R-1
 0.916
 39881.66

 LOT 1-R-2
 2.926
 127468.778

 S 00°48'26" E, A DISTANCE OF 111.40 FEET, TO AN IRON ROD FOUND;
 S 89°24'59" W, A DISTANCE OF 755.04 FEET, TO AN IRON ROD FOUND, AT THE SOUTHWEST CORNER OF SAID LOT 1, IN THE EAST LINE OF

**THENCE,** WITH THE EAST LINE OF SAID SIEBER DRIVE, N 00°05'23" W, A DISTANCE OF 109.84 FEET, TO A CAPPED IRON ROD SET, STAMPED "GSI SURVEYING", FOR THE NORTHWEST CORNER OF SAID LOT 1, AT THE

THENCE, WITH THE COMMON LINE BETWEEN SAID LOT 1 AND WITH LOT

1, OF SAID GARGANO ESTATES, AND WITH THE COMMON LINE BETWEEN

SAID LOTS 1 AND 2, OF SAID GARGANO ESTATES, CONSECUTIVELY, THE

1. N 89°17'51" E, A DISTANCE OF 336.60 FEET, TO AN IRON ROD FOUND;

2. N 00°05'23" W, A DISTANCE OF 164.05 FEET, TO A CAPPED IRON ROD

3. S 89°11'36" W, A DISTANCE OF 341.70 FEET, TO AN IRON ROD FOUND,

CORNER OF LOT 1, OF KATHRYN FAY ESTATES, AN ADDITION TO THE

THENCE, WITH THE COMMON LINE BETWEEN LOT 2, OF SAID GARGANO ESTATES AND WITH LOT 1, OF SAID KATHRYN FAY ESTATES, AND WITH THE COMMON LINE BETWEEN LOT 2, OF SAID GARGANO ESTATES AND WITH A TRACT OF LAND, CONVEYED TO HELEN L. BRADDOCK, AS

DESCRIBED IN A DEED, RECORDED IN INSTRUMENT NO. D209216949, DEED

RECORDS, TARRANT COUNTY, TEXAS, (D.R.T.C.T.), CONSECUTIVELY, N

STAMPED "GSI SURVEYING", FOR THE NORTHEAST CORNER OF LOT 2, OF

89°11'27" E, A DISTANCE OF 759.25 FEET, TO A CAPPED IRON ROD SET,

SHELBY J. HOFFMAN, R.P.L.S. NO. 6084, ON FEBRUARY 7, 2019

AT THE SOUTHWEST CORNER OF LOT 2, OF SAID GARGANO ESTATES **THENCE**, WITH THE EAST LINE OF SAID SIEBER DRIVE, N 00°09'23" W, A DISTANCE OF 20.14 FEET, TO AN IRON ROD FOUND, AT THE NORTHWEST CORNER OF LOT 2, OF SAID GARGANO ESTATES, AT THE SOUTHWEST

SOUTHWEST CORNER OF LOT 1, OF SAID GARGANO ESTATES;

FOLLOWING THREE (3) COURSES AND DISTANCES:

SET, STAMPED "GSI SURVEYING".

CITY OF DALWORTHINGTON GARDENS:

SAID GARGANO ESTATES;

SIEBER DRIVE;

THIS is to certify that I, Shelby J. Hoffman, a Registered Professional Land Surveyor of the State of Texas, have platted the above subdivision from an actual survey on the ground; and that all lot corners, angle points, and points of curve shall be properly marked on the ground, and that this plat correctly represents that survey made by me or under my direction and supervision.

PRELIMINARY NOT TO BE RECORDED

REGISTERED PROFESSIONAL LAND SURVEYOR TEXAS REGISTRATION NO. 6084

# GEOMATIC SOLUTIONS, INC. 3000 S. HULEN, SUITE 124-236, CROWLEY, TEXAS

OFFICE: 817-487-8916

PELS FIRM NO 10184400 SHELBY@CSISUDVEY COM

**PELS FIRM NO. 10184400, SHELBY@GSISURVEY.COM**Scale: 1"=50' Date: 10/11/21 DWG: 2019050-SITE PLAN

Drawn: OF Checked: SJH Job: 2019-050

## SITE PLAN

LOT 1-R-1, BLOCK 1, STRICKLAND ADDITION, BEING A REPLAT OF A PORTION OF LOT 1, BLOCK 1, STRICKLAND ADDITION, AN ADDITION TO THE CITY OF DALWORTHINGTON GARDENS, TARRANT COUNTY, TEXAS, ACCORDING TO THE PLAT RECORDED IN INSTRUMENT NO. D217254340, PLAT RECORDS, TARRANT COUNTY, TEXAS AND LOT 1-R-2, GARGANO ESTATES, BEING A REPLAT OF A PORTION OF LOT 1, BLOCK 1, OF SAID STRICKLAND ADDITION, AND LOT 2, GARGANO ESTATES, AN ADDITION TO THE CITY OF DALWORTHINGTON GARDENS, TARRANT COUNTY, TEXAS AS RECORDED IN VOLUME 388-215, PAGE 70, P.R.T.C.T.



#### **PLAT Application**

#### CITY OF DAIWORTHINGTON GARDENS

2600 Roosevell
TEL. 817-274-7368 FAX 817-265-4401
www.cityofdwg.net

Dan Dan Dan D	Delinian Die Piet Die		
Replat Amending Plat Preliminary Plat Final Plat			
Applicant's Name: Eric Strickland			
Address: 3201 Sieber Dr.			
Applicant Contact Number: 817-793-1406			
Applicant Email:			
Surveyor: SITELBY HOPEMAN ZPLS			
Address: 3000 J. Hulen	#124-236 F.W. 7x 76109		
I have purchased or have access to the City of Dalworthington Gardens Subdivision Ordinance which specifies requirements for plat submissions.  Yes No			
The attached submission complies with all applicable requirements of the City Subdivision Ordinance.  Yes No			
Erix Strikland	6/17/2021 Date		
Signature	Date		
A STATE OF THE STA	For Office Use Only		
Fee: #750.00	Date Paid: 0 18 2021 Receipt # (C 212404)		
P & Z Scheduled	Public Hearing Published:		
Council Scheduled:	Public Hearing Published:		
Pro-Rata Paid: S	Date:		

## COMMERCIAL RECORDER PROOF

EMAIL ADDRESS: <u>recorder@flash.net</u>
Deadline for submitting legal notices is <u>11:00 (am)</u> the business day before

PUBLIC NOTICE

11

12 13

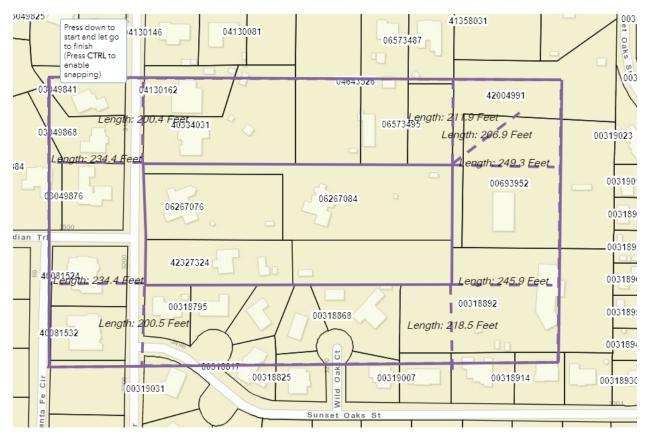
14 15

PUBLIC NOTICE

#### LEGAL NOTICE

Notice is hereby given that the Dalworthington Gardens Planning & Zoning Commission will hold a public hearing on March 28, 2022 at 6:00 p.m., and the Dalworthington Gardens City Council will hold a public hearing on April 21, 2022 at 7:00 p.m., in the Council Chambers, 2600 Roosevelt Drive, Dalworthington Gardens, Texas to consider the following: An Application from Eric Strickland, 3201 Sieber Drive, for a replat of Lot 1-R-1, Block 1, Strickland Addition, being a replat of a portion of Lot 1, Block 1, Strickland Addition, an addition to the City of Dalworthington Gardens, Tarrant County, Texas, according to the plat recorded in Instrument No. D217254340, plat records, Tarrant County, Texas and Lot 1-R-2, Gargano Estates, being a replat of a portion of Lot 1, Block 1, of said Strickland Addition, and all of Lot 2, Gargano Estates, an addition to the City of Dalworthington Gardens, Tarrant County, Texas as recorded in Volume 388-215, Page 70, P.R.T.C.T.

3-8



03049841 SCOTT AND GRETHELL CARR 3108 SIEBER DR ARLINGTON, TX 76016-2408

03049868 SHERYL SUE HOWELL 3112 SIEBER DR ARLINGTON, TX 76016-2408

03049876 PAMELA K AND ROBERT R WEBER 3501 INDIAN TR ARLINGTON, TX 76016-2426

03049884 THOMAS AND MARY LYNN SAXON 3507 INDIAN TR ARLINGTON, TX 76016 40081524 SANJAY K JAISWAL NAYNA S JAISWAL KANTILAL H JAISWAL SUDHA K JAISWAL VIRSHANK JAISWAL 3202 SIEBER DR ARLINGTON, TX 76016

40081532 HARPREET AND SUKHIJINDER S SIDHU 3206 SIEBER DR ARLINGTON, TX 76016

40081540 ERICA LYNN AND JEREMY FRANK WILSON 3601 SHADY PARK ARLINGTON, TX 76013

00319031 MANUEL J SANCHEZ 3412 SUNSET OAKS ST ARLINGTON, TX 76016 00318817 AUTHENTIC CITY MINISTRIES INC 3403 SUNSET OAKS ST ARLINGTON, TX 76016

00318787 GEORGE L BELTON JR 3411 SUNSET OAKS ST ARLINGTON, TX 76016-2419

00318795 MICHELLE AND DONALD FINNIN 3409 SUNSET OAKS ST ARLINGTON, TX 76016

00318809 JAMIE MATHEWS MORTON PO BOX 14161 ARLINGTON, TX 76094

00318833 JOHN N STEWART III AND LAURA STEWART 3204 WILD OAK CT ARLINGTON, TX 76016-5947 00318868

BILL G AND ESTHER BRAY 3205 WILD OAK CT

ARLINGTON, TX 76016-5947

00318825

JAMES H SEWELL 3206 WILD OAK CT

ARLINGTON, TX 76016-5947

00318884

AUSTIN AND ASHLEY N MAY 3207 WILD OAK CT ARLINGTON, TX 76016

00319007

CONNIE MACK AND DONNA J

**PECK** 

3301 SUNSET OAKS ST ARLINGTON, TX 76016-5946

00318892

LARRY D AND PAULA S

**CARLTON** 

3216 SUNSET LN

ARLINGTON, TX 76016-5935

00318906

CURTIS VON DER AHE 3209 SUNSET OAKS ST ARLINGTON, TX 76016-5944

00318914

DEBORAH MEEK PO BOX 153053

ARLINGTON, TX 76015

00318922

BRIAN J AND ALISE R JEWELL 3205 SUNSET OAKS ST ARLINGTON, TX 76016-5944

00693952

MICHAEL A AND NICOLE

**AUSTIN** 

3212 SUNSET LN

ARLINGTON, TX 76016

42004991

NICOLLE AND KENNETH BLOCK 3106 SUNSET OAKS

ARLINGTON, TX 76016

06573487

BYRON E AND NANCY JO WARD 3300 SUNSET LN

ARLINGTON, TX 76016-5937

06573495

HELEN L BRADDOCK 2179 N HOLLAND RD

MANSFIELD, TX 76063

04643526

HELEN L BRADDOCK 2179 N HOLLAND RD MANSFIELD, TX 76063

04643534

HELEN L BRADDOCK 2179 N HOLLAND RD MANSFIELD, TX 76063

40334031

LOUIS M AND MICHELLE

REDDEN

3111 SIEBER DR

ARLINGTON, TX 76016

04130162

DAVID JON AND KAREN D

**BOGEN** 

3109 SIEBER DR

ARLINGTON, TX 76016-2409

06267084

BEN XAVIER SMITH LACY XAVIER REEVES

3121 SIEBER DR

ARLINGTON, TX 76016

06267076

JOANIE FOWLER PACE

3131 SIEBER DR

ARLINGTON, TX 76016

42327324

BRYSON A AND ELIZABETH

ANN SWIGGART

3201 SIEBER DR

ARLINGTON, TX 76016

## NOTICE OF PUBLIC HEARINGS CITY OF DALWORTHINGTON GARDENS, TEXAS

P&Z HEARING DATE: March 28. 2022 HEARING TIME: 6:00 PM

The Planning & Zoning Commission will hold a public hearing at the above noted date and time in the City Hall Council Chambers, 2600 Roosevelt Drive to consider the proposed **Replat** request indicated on the map below. This is not a summons to appear at the hearing, but if you care to attend, you will be given an opportunity to be heard. A written statement may be filed with the City Administrator's Office, which will be presented at the Planning & Zoning Commission meeting. If additional information is desired, please contact the City Administrator's Office at 682-330-7418 (closed weekends and holidays).

CITY COUNCIL HEARING DATE: April 21, 2022 HEARING TIME: 7:00 PM

The action of the Planning & Zoning Commission is not final but is a recommendation to the City Council and is reviewed by the Council.

Application from Eric Strickland for a a replat of Lot l-R-1, Block 1, Strickland Addition, being a replat of a portion of Lot 1, Block 1, Strickland Addition, an addition to the City of Dalworthington Gardens, Tarrant County, Texas, according to the plat recorded in Instrument No. D217254340, plat records, Tarrant County, Texas and Lot l-R-2, Gargano Estates, being a replat of a portion of Lot 1, Block 1, of said Strickland Addition, and all of Lot 2, Gargano Estates, an addition to the City of Dalworthington Gardens, Tarrant County, Texas as recorded in Volume 388-215, Page 70, P.R.T.C.T., and being adjacent to location commonly known as 3201 Sieber Drive.



I AM IN FAVOR	I HAVE NO OBJECTIONS	I HAVE OBJECTIONS
COMMENTS:		
(PRINTED NAME)	(SIGNATURE)	MAIL TO: CITY OF DALWORTHINGTON GARDENS CITY ADMINISTRATOR 2600 ROOSEVELT DRIVE DALWORTHINGTON GARDENS, TX 76016
(ADDRESS)	(CITY, STATE, ZIP	For questions: 682-330-7418 or lhazel@cityofdwg.net